

# **Global Peatlands Assessment: Europe**

Status of Peatlands
Hotspots of change
Hotspots of response
Knowledge Gaps

Tuula Larmola Coordinating lead author

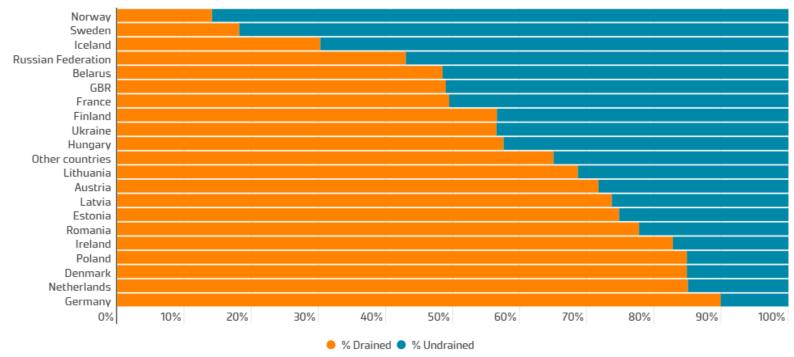


# Almost 50% of the European peatland area is degraded

Over 50% of Europe's peatlands located outside EU

5.4.1 Status of Peatlands, Box 5.1

#### Status of peatlands

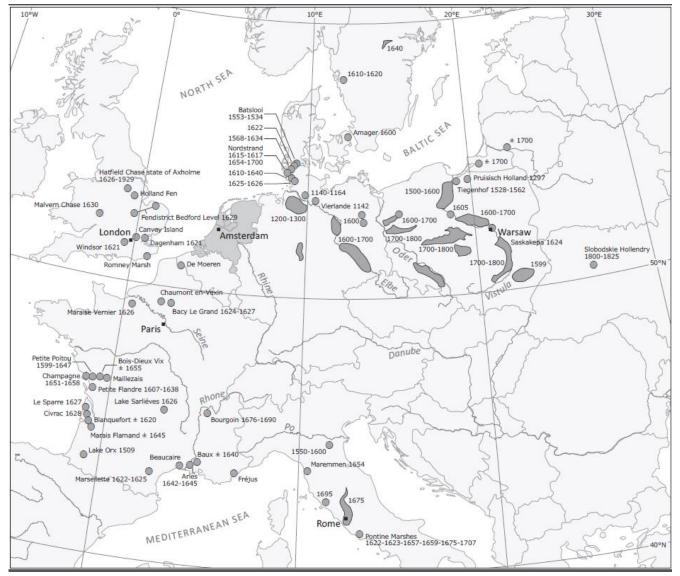




Proportion of drained and undrained peatlands in Europe per country (partly including organic soils). Calculations are based on the drained area for forestry, agriculture and peat extraction. \*Sum of European countries with less than 100,000 hectares of peatland area. Source: Global Peatlands Assessment data retrieved from the Global Peatland Database compiled by the Greifswald Mire Centre.



# Large-scale, drainage-based economic use of peatlands began in Europe over a 1000 years ago



Export of Dutch peatland reclamation expertise to other European countries (from Joosten & Tanneberger 2017; after Danner et al. 2005).

Long-term drainage caused land reclamation and production but also land subsidence, at rates of c. 6 mm/year, max c. 8 m/1000 year (Ruyssenaars et al. 2020).

1st documented peatland drainage to increase tree stand productivity, Norway 1700's, larger scale after WWII

5.4.2. Drivers of Change



#### **Peatland use in the EU**

Food, fodder

Timber

Energy production from peat extraction

Rewetted 1% area

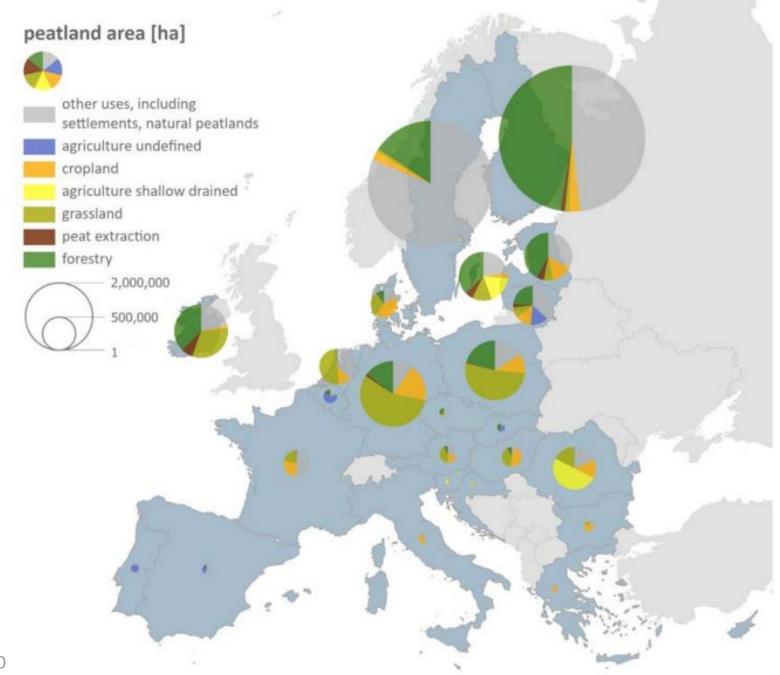
**Europe** including All European countries the 2<sup>nd</sup> largest current GHG emitter from drained peatlands 582 Mt CO<sub>2</sub>eq/ year

The highest historical emitter in cumulative terms

Peatland area and proportions of different land use categories per country in the EU. and the GHG estimate for Europe

Source: Global Peatlands Assessment data retrieved from the Global Peatland Database compiled by the Greifswald Mire Centre

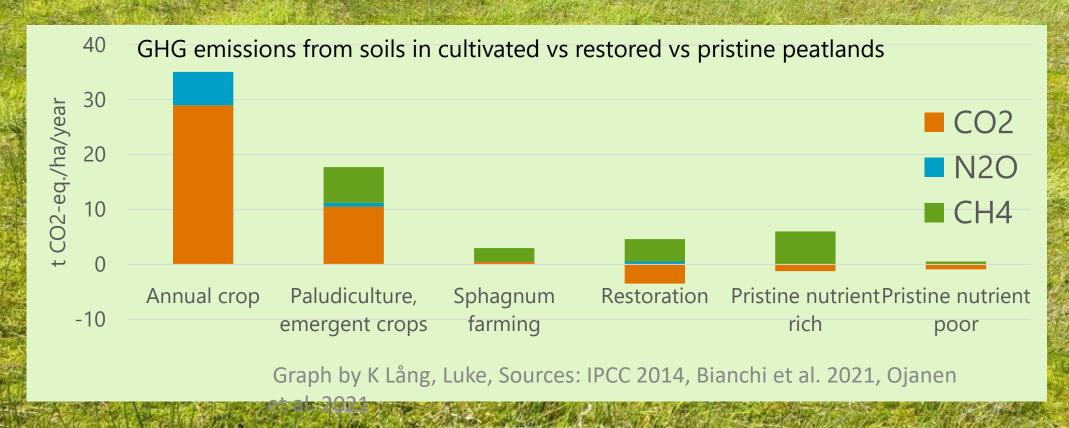
5.4.2. Drivers of Change



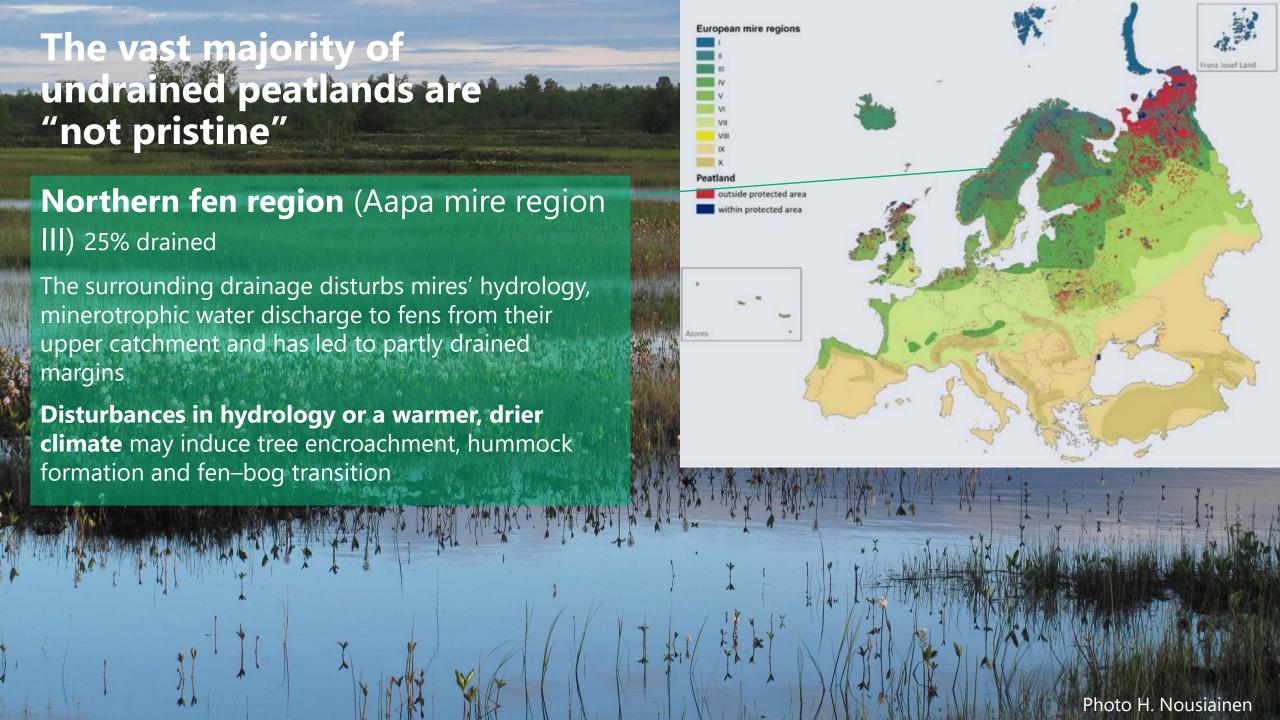


# Sustainable management and restoration- a cost efficient nature-based solution

to mitigate GHG emissions, to halt biodiversity loss and support climate change mitigation



5.4.3 Hotspots of Change: Paludiculture Sphagnum farming Hankhauser Moor photo T. Larmola



### Large and rapid losses of old permafrost locked carbon begun

#### Arctic seepage and polygon mire region I; Palsa mire region II

Greater than 50% reduction in palsa or peat plateau area since the late 1950s (Zuidhoff and Kolstrup 2000; Borge et al. 2017).

Permafrost peatlands in Europe are close to or may have already passed a climatic tipping point. All of Fennoscandia will become climatically unsuitable for peatland permafrost by 2040 (Fewster et al. 2022).



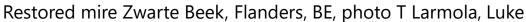
## Policy context and options for action

Policies presented for 5 most peatland-rich countries (in ha): Russia, Finland, Sweden, Norway, Belarus

5 countries with ambitious approaches: Denmark, Germany, Ireland, Lithuania, UK.

Examples of 17 countries' targets and implementation actions for protecting, restoring and rewetting peatlands in Annex IV (Table IV.2) as in August 2022









involves direct engagement between peatland ecologists, land managers, farm advisors, catchment scientists and local farming communities.

developed a results based agri-environment payment scheme (Result-Based Agrienvironment Payment Schemes [RBAPS] to reward farmers for managing their lands for good peatland habitat quality supported by state

Community Wetlands Forum established in 2013, is supporting local groups to conserve, restore and appreciate their local peatlands.

The state is also supporting rewetting of former state owned Bord na Móna (the Irish Turf Board) peatlands from the perspective of reducing carbon losses

Photo from GPA



Finland: How to Manage Peatland Forests More Sustainably?

Potential benefits of continuous forest cover forestry practices:

Lower impact to environment conditions in forest stand

Controlled rise in soil water-table level due to impact of remaining tree stand evapotranspiration

Reduced/no need for ditch network maintenance

Reduced soil CO2 emissions from peat due to reduced change in soil water-table after harvesting

Reduced inputs of water and plant nutrients to surface water bodies

## **Knowledge Gaps I**

#### Peatlands' status in the region

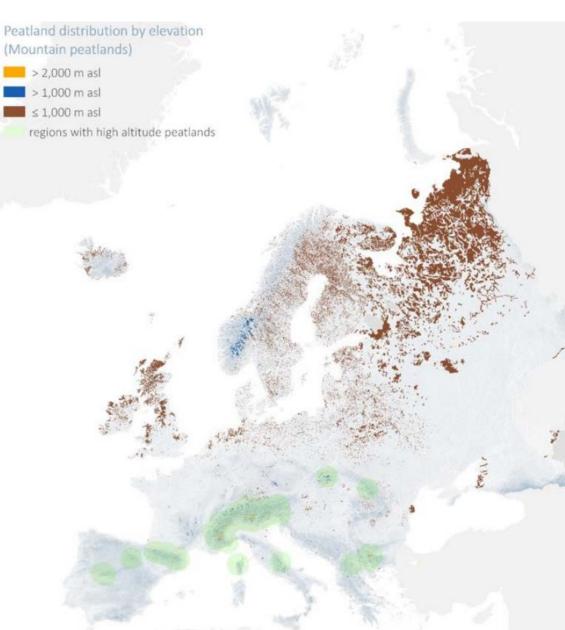
- The area of organic soils under agricultural use underestimated in National Inventory Reports (NIR) compared to data of the European Peatland map, in 15of 28 studied European countries (Martin and Couwenberg 2021). The extent of agricultural peat soils 37%, 1.6 million hectares larger.
- Biodiversity assessment is limited to habitats.
   Knowledge gaps at the species level for almost all groups (except birds and vascular plants), and especially for invertebrates, fungi and microbes.
- Considerable gaps in peatland hydrology and its integration into basin hydrology and the status of the peat deposits.



# **Knowledge Gaps II**

Highland peatlands neither properly recognized in regional mire classification nor appropriately addressed in the peatland conservation and restoration strategies or relevant policies





# **Knowledge Gaps III**

No European country has completed national inventories of peatlands ecosystem services as part of **natural capital accounting**, but significant steps have been made in Ireland, the UK and Finland.

- 1. step **Peatlands (or wetlands) in almost all national inventories of ecosystem services** that EU countries provided within the EU Biodiversity Strategy to 2020 (2011-2020).
- 2. step **Valuation of the ecosystem services**, has been rarely applied to peatlands.
- 3. step, **The development of mechanisms for payment of ecosystem services** in Europe is in its infancy Integration of ecosystem services in the economies requires developing financial, fiscal, certification, eco-compensation and other mechanisms.





https://www.unep.org/resources/globalpeatlands-assessment-2022





# **Global Peatlands Assessment:** The State of the World's Peatlands

EVIDENCE FOR ACTION TOWARD THE CONSERVATION, RESTORATION, AND SUSTAINABLE MANAGEMENT OF PEATLANDS

Coordinating Lead Authors: Franziska Tanneberger (GMC/ University of Greifswald, Germany), Tuula Larmola (NRI Finland - Luke, Finland), Andrey Sirin (Russian Academy of Sciences, Russia).

Contributing Authors: Cristina Arias-Navarro (European Commission (EC) Joint Research Centre (JRC), Spain), Catherine Farrell (LIFE on Machair, Ireland), Stephan Glatzel (University of Vienna, Austria), Aleksandr Kozulin (National Academy of Sciences of Belarus, Belarus), Poul-Erik Laerke (Aarhus University, Denmark), Jens Leifeld (Agroscope, Switzerland), Raisa Mäkipää (NRI Finland, Finland), Tatiana Minayeva (Care for Ecosystems, Germany), Asbjørn Moen (Norwegian University of Science and Technology, Norway), Hlynur Oskarsson (Agricultural University of Iceland, Iceland), Mara Pakalne (University of Latvia, Latvia), Jūratė Sendžikaitė (Nature Research Center / Foundation for Peatland Restoration and Conservation, Lithuania).

Peer Reviewers: Rebekka Artz (James Hutton Institute, UK), Luca Montanarella (European Union (EU) Soil Observatory of EC, Italy), Andrew Moxey (Pareto Consulting, UK), Olivier Hirschler (Thünen Institute, Germany), Florence Renou-Wilson (University College Dublin, Ireland), Rosie Everett (Northumbria University, UK), Benjamin Gearey (University College Cork, Ireland), Owen Greene (University of Bradford, UK), Hannu Salo (Bioenergy Association of Finland, Finland), Hui Zhang (Chinese Academy of Sciences, China), Xiaohong Zhang (WI, China).

Information: Ab Grootjans (University of Groningen, The Netherlands) and Wiktor Kotowski (University of Warsaw, Poland) and Jenny Lonnstad (Swedish Environmental Protection Agency (EPA), Sweden), for helping in the development of the drafts. Rosie Everett (Northumbria University, UK) and Benjamin Gearey (University College Cork, Ireland), for providing information to the final chapter's draft.











Photo T. Larmola